

KERMADEC ISLANDS DXPEDITION 2010

The Kermadec Islands

1,100 km northeast of Auckland (ZL1)1,000 km south of Tonga (A3)1,400 km west of Norfolk Isl (VK9N)






Raoul Island



The Team



DJ7EO Markus



DJ9RR Heye



SP5XVY Robert



DL8OH Dieter



DJ5IW Gerd



DL3DXX Dietmar



DL1MGB Chris



DL5LYM Tom

The Team



DL8LAS Andre




SV2KBS Vicky



DL5XL Felix



DK1II Franz



DL6FBL Ben



DL5CW Andy



On the road again after ... VK9DNX, VK9DWX ... More than 100,000 QSOs On the air 160 – 6 meters Extensive RTTY operation Be successfull on low bands Give "little pistols" a chance Set operating standards for large DXpeditions CQWW-CW



Restrictions by Department of Conversation (DoC) Volcano & earth quakes

No public transportation to the island



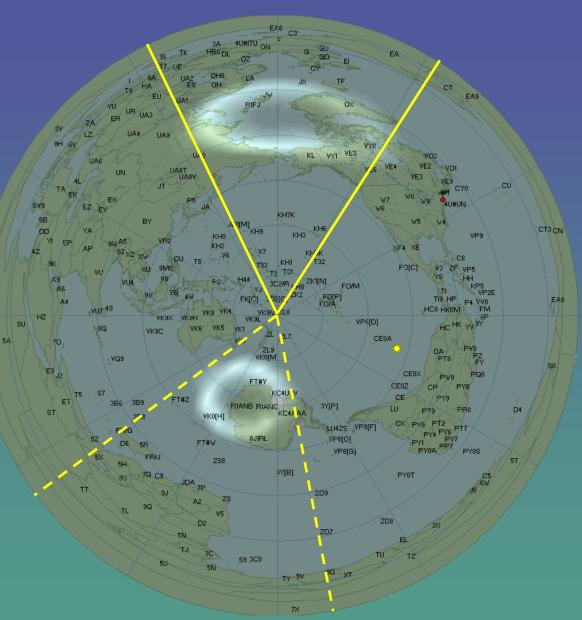
Big eruption in 1964

Challenges

Aurora Oval

JA	8,500 km
PY1	12,500 km
W1	13,000 km
EU	17,000 km

VK2 3,000 km ZL1 1,000 km



Former activities





ZM8CW 2000,2001,2003

R Sotton, 100 Wright &d. 822, Autikati, New Zealand

ZLBRS

Nated Issued, (2000)11 Research College Droop

THANG



ACULISIAND - KERMADEC ISLAND GROUP DISITION, 177.55W 29.155 UTA OC-039 TOTA OC-039 TOTA OC-039 CQ Zone 32 GRID AG-10 THE KERMADEC DX ASSOCIATION POBOX 56099, TAWA, WELLINGTON, NEW ZEALAND

ZL8RS 1998



Preparations




March 2010 Archives by thread



More info on this list...

Starting: *Tue Mar 2 11:45:41 CET 2010* **Ending**: *Wed Mar 24 08:49:30 CET 2010* **Messages**: 66



28 29

- 8 × 🟠 👻 W 🕶 Wikipedia (de) P sation About Guestbook Sponsoring Service Webcam se the ZL8X Book /IGB, June 10th 2011, 15:27 7.06.2011 IGB. June 7th 2011, 20:52 ls Hilfe Alle Formeln anzeigen EFGHIJKLMNOPQ U WV. Total IW EO RR II MGB DXX CW LYM XL FBL OH WPX XVY CL II ZL Route Serial number Comment Value Weight Shipp Checked baggage Checked baggage 1530 via SA Checked baggage 1497 via SA Checked baggage via SA Checked baggage Robert Checked baggage Franz maybe for 6m beacon and spare trx with 2nd RX; Checked baggage via SAX ctronic file on each PC) Checked baggage on each compute ner edition) Checked baggage - Screws - remaining parts from assembly LPA PCBs from DK1II Checked baggage parts ordered from Elecrat Checked baggage Checked baggage Checked baggage via SAX Checked baggage via SAX via SA Checked baggage Robert Checked baggage Checked baggage Franz Checked baggage via SA) Checked baggage 7009121 Alinco DM330MVE Checked baggage +F

Materialliste 🗉 Fotobuch MK2 todo Questions_Claymore II Einkaufsliste Flights Bastelaktionen pelis Heringe TODO Advance Party 📑

K3

Racking sea freight

701



BOX

BOX # 10

10

вох # 11

Flying the new Airbus A380



© 2010, 2011 Team ZL8X

all all

الإمارات

Welcome Down Under!



Famous MV Braveheart



FT5XO, VP6DX, VP8GEO, VP8ORK, VP8THU, ZL8R, ZL9CI

Braveheart crew



Broughty

Richard



Emily & Mat





Carl



Inspection by DoC

Inspection by DoC

© 2010, 2011 Team ZL8X

If you want QSOs, give us beer...





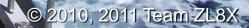









ACTION OF THE DESCRIPTION OF THE



Passing Esperance Rock



Maritime mobile



© 2010, 2011 Team ZL8X



BRAUFHER





Unloading 7

TIT

© 2010, 2011 Team ZL8X

13

Unloading

cialists

- Jens





© 2010, 2011 Team ZL8X

lying Fox

Welcome to Raoul Islands

raoul island nature reserve entry by permit only department of conservation





Nicki



Jess



Terry



Tim



Maree



Nigel



Toby



Sian

Raoul Island

West Camp ~ 600m

Image © 2011 DigitalGlobe



DoC

N ()

())

3

um: 11/24/2006 🕗 2006

29°14'39.86" S 177°56'01.58" W Höhe 0 m

East Camp "Woolshed"

4 Stations - Elecraft K3 - ACOM 1000 - Microham MKII

Supervisor PC (+ 50 MHz) Satellite internet connection WIFI to West Camp

Kitchen Cafeteria Showers Toilet



East Camp "Woolshed"

Image © 2011 DigitalGlobe

02010 Google

West Camp "Airstrip"

4 Stations

- Elecraft K3
- ACOM 1000
- Microham MKII

WIFI to East Camp Fridge EU/JA 330°

80m: 4-Square 40m: 4-Square 30m: 4-Square 20m: 4el. V. Dipole Array 17m: 3el. Spiderbeam Monobander 15m: 4el. V. Dipole Array 12m: 3el. Spiderbeam Monobander 10m: 4el. V. Dipole Array

2-Wire Beverage USA/VK7 2-Wire Beverage EU sp/EU lp

Two 2-wire beverages



Image © 2011 DigitalGlobe

10

15

20

(12)

(17)



<mark>8</mark>6

NA

50°

Bildaufnahmedatum: 11/24/2006 💋 2006

29°14'35.88" S 177°56'15.28" W Höhe 0 m

Google Maps doesn't show everything...

Monoband Spiderbeams



Vertical Dipole Array






4-directions beverage system



4-directions beverage system





Titanex V160





Daily routine

WILLI ISLAND

C

12 0.891 261 ... 1-×812

© 2010, 2011 Team ZL8X

G 1 2

240 VAC

Daily routine

HEAL

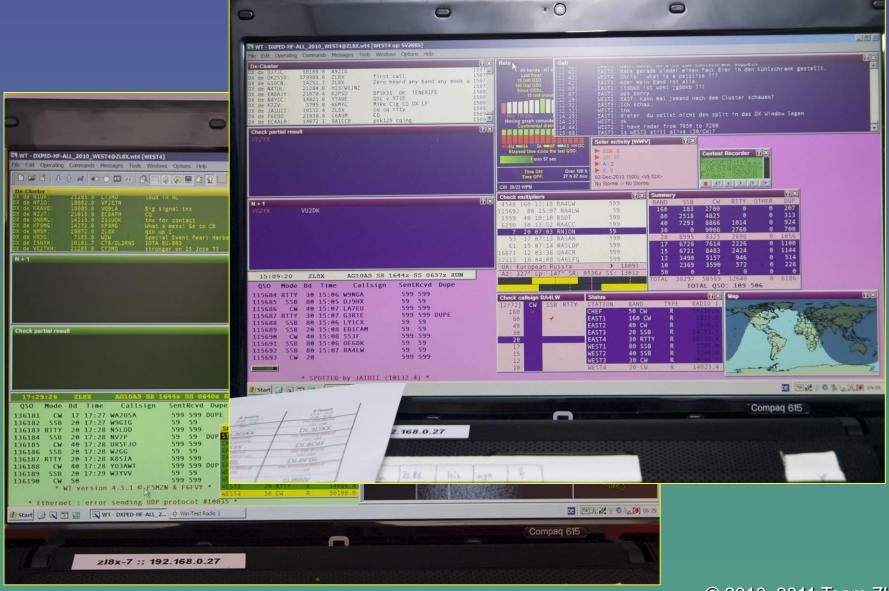
DADO

....

© 2010, 2011 Team ZL8X

and a

Radio art









Cafeteria

ane.

© 2010, 2011 Team ZL8X

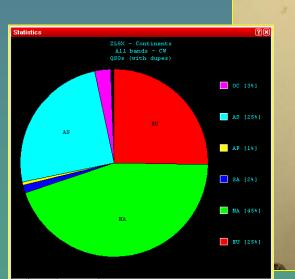
和於且

Felix' birthday



CQWW CW M/M - Oceania Record

Summa	гу					?>
BAND	QSO	CQ	DXC	DUP	POINTS	AVG
160	516	25	46	14	1469	2.85
80	1303	33	95	53	3850	2.95
40	2456	35	122	77	7270	2.96
20	2711	34	127	93	7993	2.95
15	3622	36	134	155	10685	2.95
10	1284	32	77	42	3743	2.92
TOTAL	11892	195	601	434	35010	2.94
	FINAL	SCO	DRE:	27	867 960	




\Log\Targets\Continents/



ARRL 10m contest ? NEXT WEEKEND !

🔍 WT - ARRL-10-MIXED_2010_EAST1@ZL8X.wt4 [EAST	1 op: DL6FBL]				
File Edit Operating Commands Messages Tools Windows Options Help					
🗋 🗅 🖆 📫 🕆 🕆 🚔 🚧 🏷 🖸 🗛 🔍 🖗	à 💂 👌 😥 🔐 📨 🕲 🗖 😢 🖬 🖄 🛤				
Dx-Cluster Dx-Cluster Check partial result JF35AD	Check multipliers ?X CW 42 SSB 00:23 JA1UAV 59001 JA: Japan 05141 Az: 326° Lp: 146° SR: 2151z SS: 0746z	Rate P Band: 10 - Mode: SSB Last hour: 42 0/h 10 last 0SO: 216 0/h 100 last 0SO: 0 0/h Since 00002: 42 0/o - 15 last minutes - Min: 12 0/h My = 160 0/h Moving graph compute on 15 mins Continental dividuation EU NA SA AF AF AS Over 100 h Time 0FF: 0 min Last band changes: nm: Run: - Mult: - All bands - All modes Time by mult: All bands - All modes Time by context	Sen 59 59 59 59 59 59 59 59 59 59 59	N° Rcvd 034 59 001 035 59 001 036 59 001 037 59 001 038 59 001 039 59 001 040 59 001 041 59 001 042 59 001	
1 1 <th1< th=""> <th1< th=""> <th1< th=""></th1<></th1<></th1<>					

Beer Contest



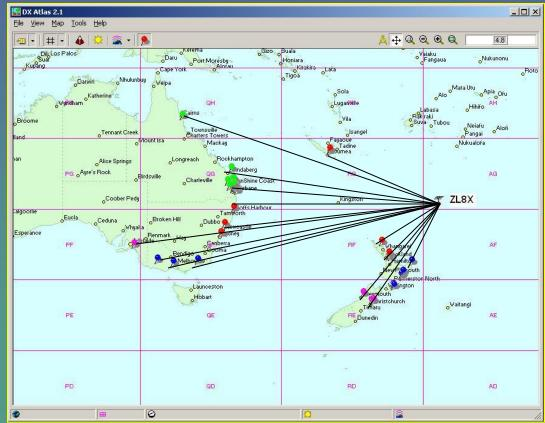




Magic band

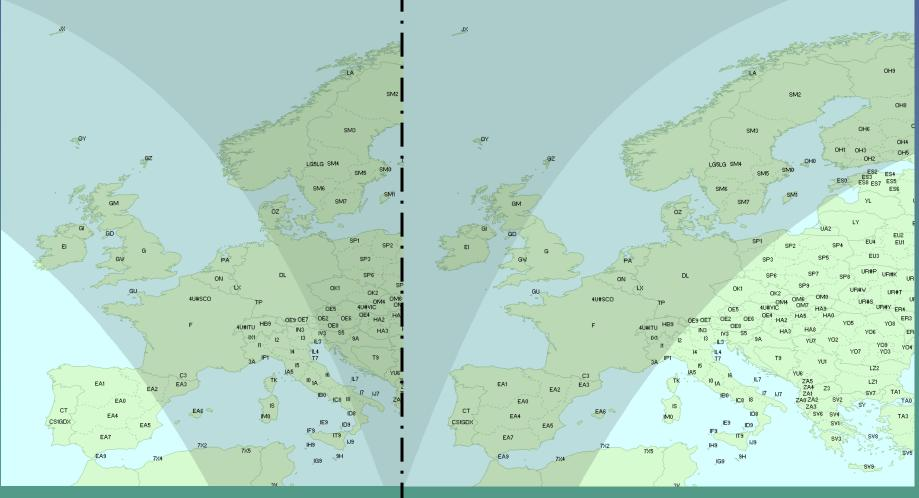






Europe on Topband

Short Path Sunrise on ZL8: 1645z Last QSO 1712z Long Path Sunset on ZL8: 0636z First QSO: 0611z Last QSO: 0711z


















Kermadec history

- 1788 First visit by Lt. Watts and Capt. Sever
- 1793 Named by Admiral d`Èstecasteaux
- 1810 Centre of whaling grounds1860
- 1814 Volcanic eruption
- 1837 Settled by food traders for whalers
- 1845 Evacuated after earthquakes and eruptions
- 1917 German raider "Wolf" at Denham Bay
- 1938 Permanent radio & met station
- 1990 Marine reserve



^{© 2010, 2011} Team ZL8X

Exploring the island









IN MEMORY OF MARK KEARNEY

1973 - 2006

WHO DIED IN THE ERUPTION AT GREEN LAKE ON 17 MARCH. MARK EMBODIED ALL OF THE FINEST QUALITIES OF THOSE PEOPLE WHO ARE DRAWN TO LIVE AND WORK ON THIS ISLAND THAT HE LOVED. MARK TOUCHED THOSE WHO KNEW HIM THROUGH HIS TOLERANCE, GOOD HUMOUR, KINDNESS, INGENUITY AND WORK ETHIC.

HE WILL BE REMEMBERED ALWAYS WITH RESPECT & LOVE

PART OF RAOUL ISLAND FOREVER

REST IN PEACE

Webcam





2010 Nov 04 07:15 am NZDT

© Institute of Geological and Nuclear Sciences Ltd.



Wildlife

Wildlife

© 2010, 2011 Team ZL8X

Wildlife

NO.

Wildlife








Island museum








Island museum (adults section)



Hard Rock CAFE Raoul Island





Technical Museum

Radio Station



Met Station





Island Brewery







Good bye party









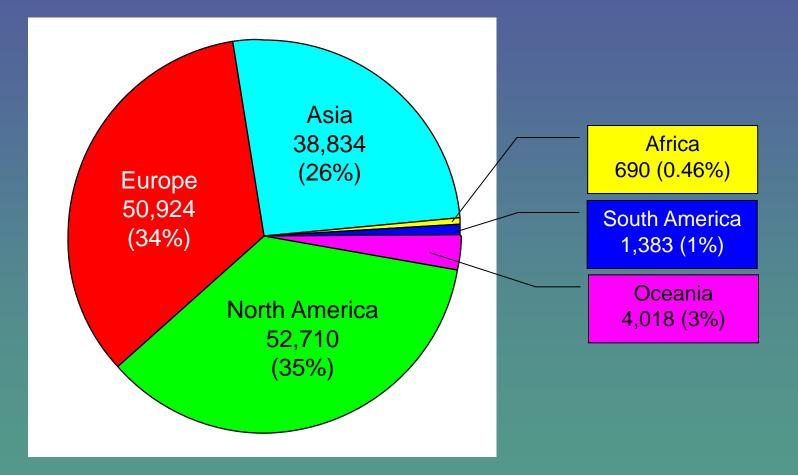
QSO Statistics

	CW	SSB	RTTY	Band	7
160m	4,001	205	0	4,206	1.
80m	7,515	2,909	0	10,424	2.
40 m	12,586	8,308	2,010	22,904	3.
30m	11,158	0	3,304	14,462	<mark>4</mark> ,
20 m	13,243	11,307	3,230	27,780	
17m	9,917	8,383	2,644	20,944	3
15m	14,075	9,288	3,149	26,512	6,
12m	6,013	4,278	1,469	11,760	6
10m	5,501	2,970	1,035	9,506	53
6m	24	49	0	73	6,
Mode	84,033	47,697	16,841	148,571	

Top DXpeditions				
1. VP6DX	183,686			
2. D68C	168,722			
3. 3B9C	153,113			
4. <mark>ZL8X</mark>	148, <mark>5</mark> 71			

31,219 Uniques
6,294 QSOs with Germany
658 QSOs with Austria
536 QSOs with HB9/HB0
6,682 QSOs with Italy

QSO Statistics



Financials

Credit

Team members (14) Individual "donations" (including direct QSLs!) Club donations After-Expedition sale 99,400 EUR 34,300 EUR 11,500 EUR 2,000 EUR

Debit

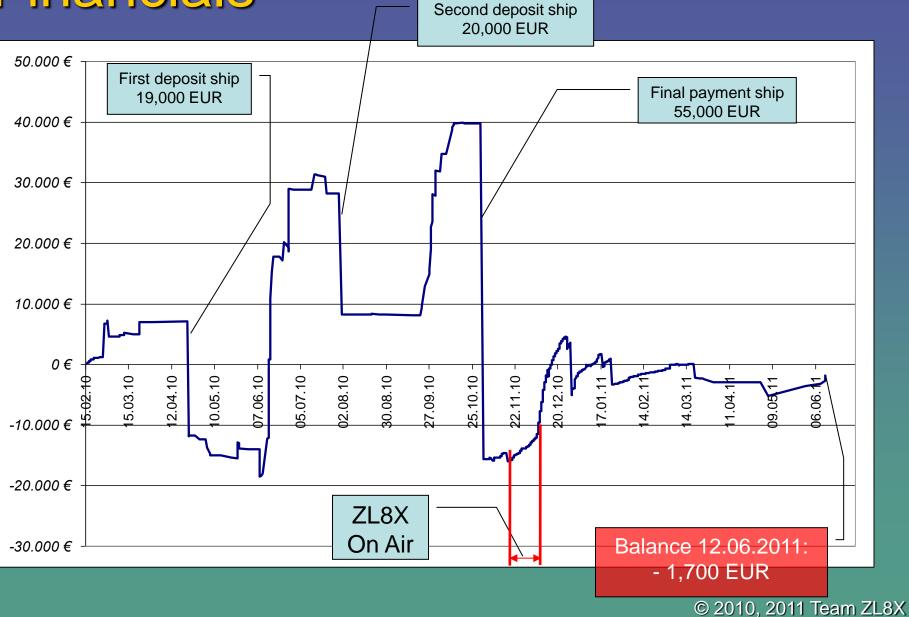
Boat charter9Flights/Accodmodation2Technical Equipment1Permissions/fuel1Sea freight1InternetQSLsOthers1

94,000 EUR 20,200 EUR 14,000 EUR 8,600 EUR 6,500 EUR 1,100 EUR 3,000 EUR 1,500 EUR

147,200 EUR

148,900 EUR

Financials






Designed by Stan SQ8X

Managed by Mario DJ2MX





Thank you

Individual Sponsors: DJ0QN DJ8NK DK2JW DL6LAU K3CB Gaetano Cusumano QRO-SHOP DL2OE DJ3WE G3SVD DJ7JC DF3CB HB9ASZ DK3HV DL4LAM DL8WPX K6HP VU2PAI N4LZ SM6CVX AF6PK W6SZN OK2SK WB6MMV SM5AQD SV1JG and many others!



... another DXpedition of the Bavarian Contest Club